Geographic Information Systems:

Finding the Spatial Parameters of Public Health

Jennifer Ann McGetrick mcgetric@ualberta.ca

Presentation Overview

- O What's Public Health?
- Public Health Geographic Information Systems (GIS)
- o Future Issues in Brief
- Topic in Focus: Community Based Participatory Research (CBPR)



http://www.sph.tulane.edu/publichealth/bsph/images/public-health-hands_1.jpg

Topic in Focus




"Public health is the science and the art of preventing diseases, prolonging life, and promoting physical health ... "

"through organized community efforts and the development of the social machinery which will ensure to every individual in the community a standard of living adequate for the maintenance of health

...

"... the sanitation of the environment, the control of community infections, the education of the individual in principles of personal hygiene, the organization of medical and nursing service for the early diagnosis and preventive treatment of diseases."

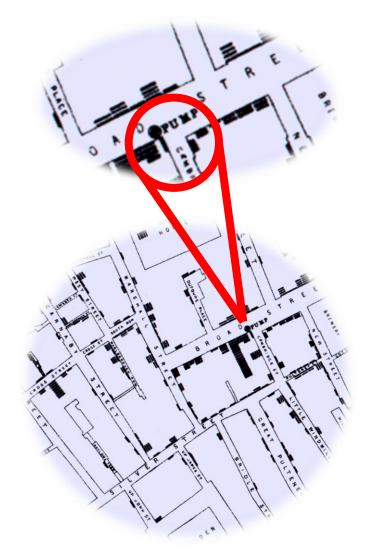




Charles-Edward Amory Winslow, 1920: "The untilled fields of public health" in *Science* 51(1306)

Public health is the science and the art of preventing diseases, prolonging life, and promoting physical health through organized community efforts and the development of the social machinery which will ensure to every individual in the community a standard of living adequate for the maintenance of health ... the sanitation of the environment, the control of community infections, the education of the individual in principles of personal hygiene, the organization of medical and nursing service for the early diagnosis and preventive treatment of diseases."

Public Health GIS



Dr. John Snow:

<u>Father of Epidemiology</u>

Cholera Outbreak


Soho London, 1854

Investigated the epidemic with spatial epidemiology:

- 1) Ecological scale
- 2) Case/control reasoning
- 3) Statistical analysis

http://jcsites.juniata.edu/faculty/rhodes/ida/images/snowmap1e_1854.gif

Public Health GIS



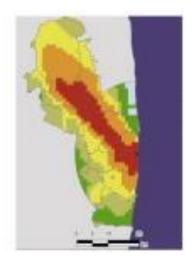
http://www.ph.ucla.edu/epi/snow/graphics/cricketfig6.jpg

Public Health GIS


- o Research
- o Disease surveillance
- o Risk analysis
- Health care planning and policy
- Demographics
- Public outreach communication

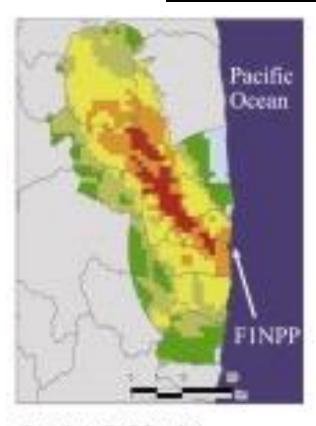
http://www.esri.com/news/arcnews/winter0607articles/winter0607gifs/p6p2-lg.jpg

Public Health GIS: Research

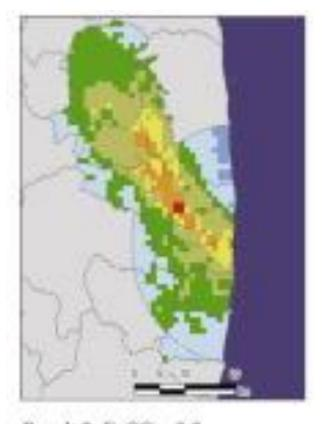


Without Decontamination EeCC = 0.6





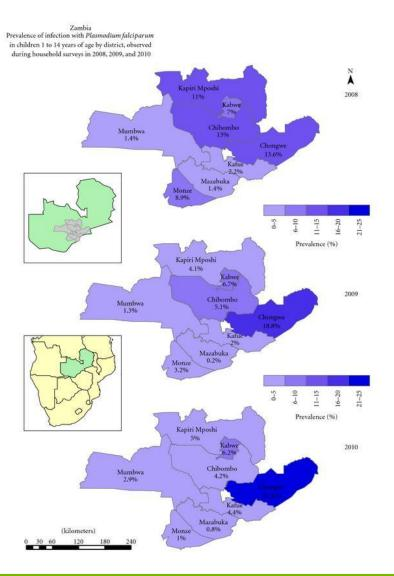
Result 1: EeCC = 0.6

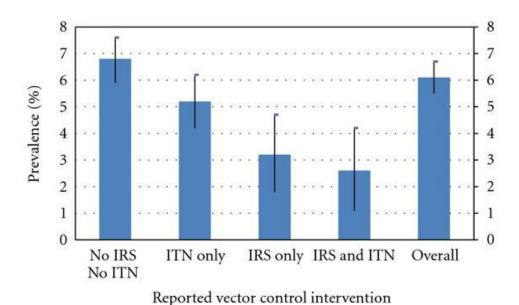


Result 2: EeCC = 0.2

Yasutaka, T., Iwasaki, Y., Hashimoto, S. ... Nakanishi, J. (2013). A GIS-based evaluation of the effect of decontamination on effective doses due to long-term external exposures in Fukushima. Chemosphere. 93(6), 1222-1229.

Public Health GIS: Disease Surveillance





Chanda, E., Munyongwe Mukonka, V., Mthembu, D. ... Shinondo, C. J. (2012). Using a Geographical Information-System-Based Decision Support to Enhance Malaria Vector Control in Zambia.

Journal of Tropical Medicine. 2012, Article ID 363520.

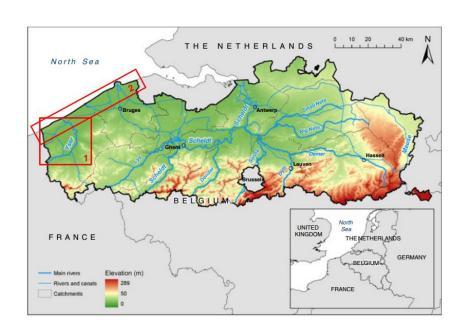
What's Public Health? Public Health GIS

Future Issues

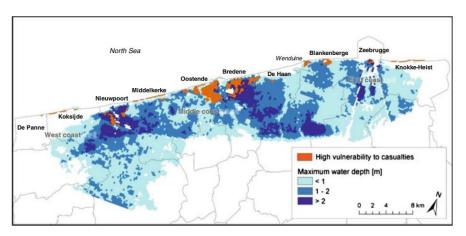
Topic in Focus

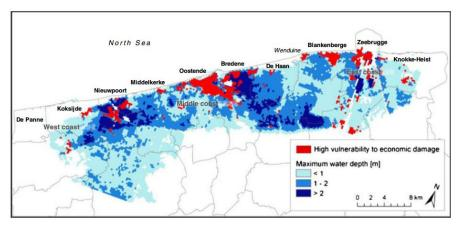


Public Health GIS: Risk Analysis

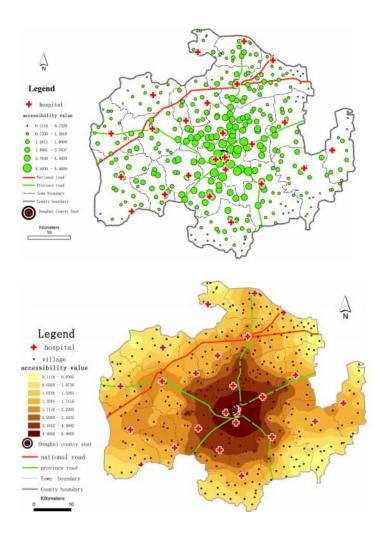


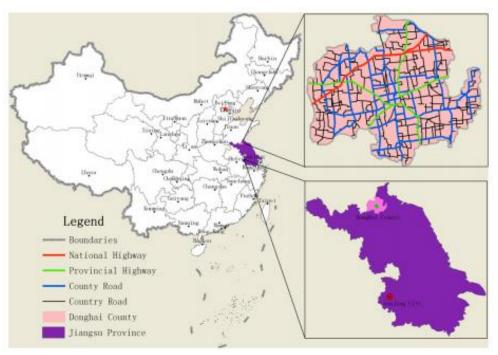
Kellens, W., Vanneuville, W. Verfaillie,
 E. ... De Maeyer, P. (2013). Flood Risk
 Management in Flanders: Past
 Developments and Future Challenges.
 Water Resources Management. 27, 35853606.





Public Health GIS: <u>Health care planning</u> and policy





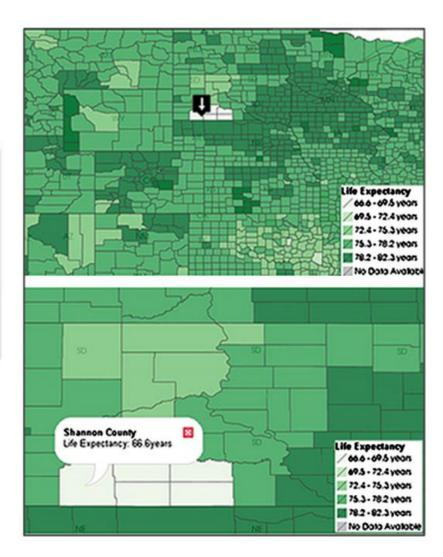
Hu, R., Dong, S., Zhao, Y... Li, Z.(2013).

Assessing Potential Spatial Accessibility
of Health Service in Rural China: A Case
Study of Donghai County. Journal for
Equity in Health. 12, 35.

Public Health GIS: Demographics

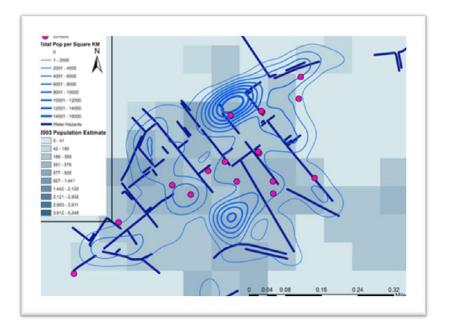
County Name	State o	Life Expectancy min=66.6 years average=76.4 years max=81.3 years	Infant Mortality min=0.0 deaths average=7.3 deaths max=23.7 deaths	Percent Uninsured min=3.6 % average=13.4 % max=35.7 %	Smoking Rate min=3.6 % average=23.4 % max=46.2 % ¢
Bennett County	SO	66.6 years	3.3 deaths	24.1 %	28.8 %
Jackson County	SD	66.6 years	18.4 deaths	27.2 %	20.2 %
Shannon County	SD	66.6 years	15.7 deaths	29.3 %	42.4 %
Todd County	SD	66.6 years	14.9 deaths	30.9 %	39.9 %
Collinary ob,	10	50.0 years	44.4 deaths	17.1%	27.0 %
Mariboro County	sc	69.6 years	10.6 deaths	19.2%	35.7 %
Petersburg city	VA	69.6 years	12.6 deaths	18.1 %	26.0 %
Phillips County	AR	69.8 years	10.4 deaths	26.0 %	20.9 %

Sopan, A., Song-le Noh, A., Karol, S., ...
Shneiderman, B.(2012). Community Health
Map: A geospatial and multivariate data
visualization tool for public health
datasets. Government Information
Quarterly. 29(2), 223-234.



Public Health GIS: <u>Public outreach</u> communication





Curtis, A., Blackburn, J. K., Widmer, J. M., Morris Jr, J. G. (2013). A ubiquitous method for street scale spatial data collection and analysis in challenging urban environments: Mapping health risks using spatial video in Haiti.

International Journal of Health Geographics. 12, Article number 21.

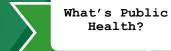
Topic in

Focus

Future Issues in Brief

- Patient privacy and confidentiality
- o Representing human spatial scale
- Availability of spatially referenced health outcome data
- Comparability of spatial epidemiological analyses
- o Differences in spatial resolution between data sets
- o Intensive computational requirement of bio-statistical analyses

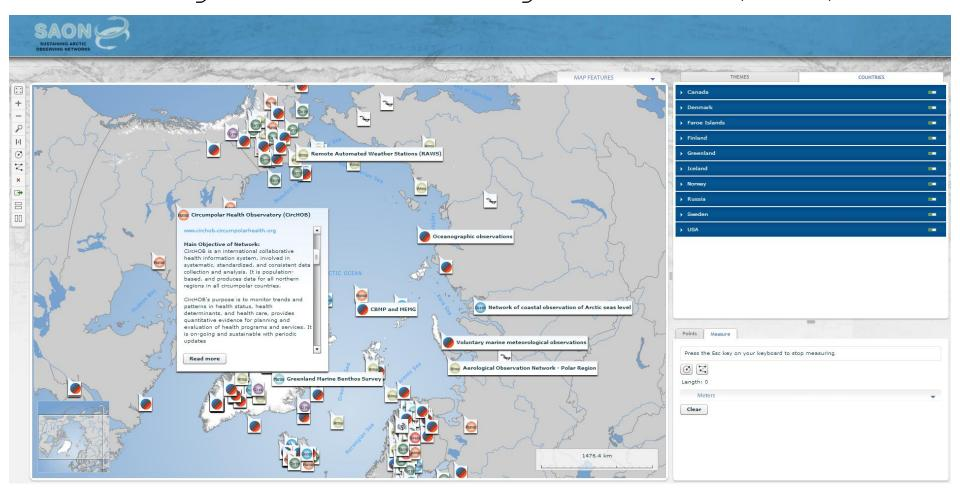
http://www.esri.com/news/arcnews/winter0607articles/winter0607qifs/p6p2-lq.jpq



Health?

Topic in Focus: Community Based Participatory Research

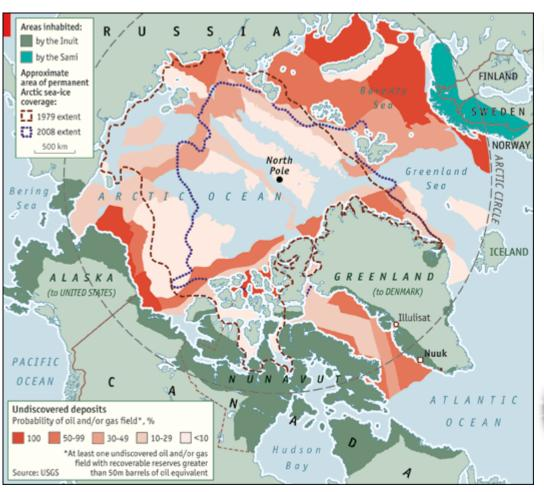
Sustaining Arctic Observing Networks (SAON)



http://portal.inter-map.com/saon/#mapID=26&groupID=441&z=1.0&up=0.0&left=0.0

Topic in Focus: Community Based

Participatory Research





http://www.fosjm.org/images/the-life-and-culture-of-the-yupik-people-of-alaska.jpg; http://2.bp.blogspot.com/-oeRpIn-tHIg/TJJ9pVgldtI/AAAAAAAAAMGk/30vg5ByDjNA/s1600/Alaska+Oil+Pipeline.JPG; http://www.nunatsiaqonline.ca/stories/article/65674indigenous_statement_calls_for_ban_on_all_arctic_oil_development/; http://www.grida.no/publications/et/pt/page/2580.aspx; http://s.wsj.net/public/resources/images/OB-WB566_arctic_E_20130121154402.jpg; http://media.economist.com/images/20090718/CIR904.gif; http://barentsobserver.com/en/arctic/crackdown-

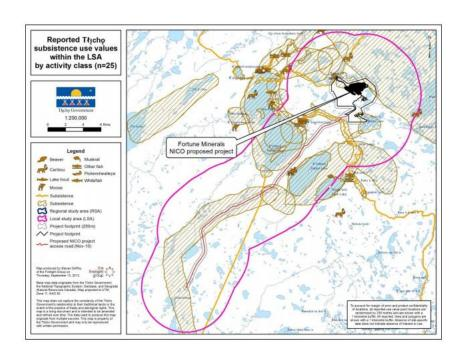
AROTIC COUNCIL APKTUЧЕСКИЙ

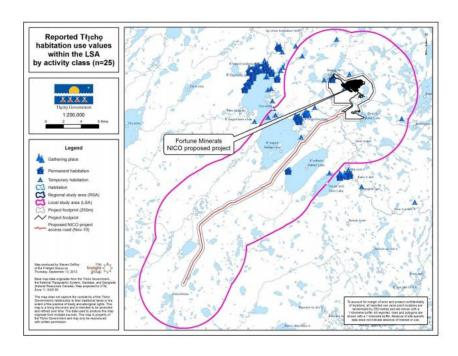
COBET

Future Issues


Topic in Focus: Community Based Participatory Research

 Relational autonomy as a social determinant of health





http://www.reviewboard.ca/upload/project_document/EA0809-004_Traditional_Knowledge_and_Use_Study_Tlicho_Government.PDF



Charles-Edward Amory Winslow, 1920: "The untilled fields of public health" in *Science* 51(1306)

" ... organized community efforts and the development of the social machinery which will ensure to every individual in the community a standard of living adequate for the maintenance of health

http://upload.wikimedia.org/wikipedia/commons/thumb/f/f6/Charles-Edward_A._Winslow.jpg/220px-Charles-Edward_A._Winslow.jpg



mcgetric@ualberta.ca



